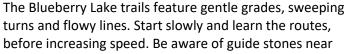


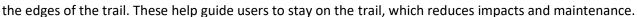
Green Mountain National Forest

Blueberry Lake Trails

Information:

The Blueberry Lake Trail network is managed by the U.S. Forest Service in partnership with the Mad River Riders, the local chapter of the Vermont Mountain Bike Association (MRR-VMBA), and numerous volunteers. Design, construction and maintenance of the trails has been made possible through the MRR-VMBA's professional support, Recreational Trails Program grant funding administered by the State of Vermont, and contributions of funding, labor and materials from people like you! These trails are made possible because of your support.







Directions: From Vermont State Route 100 in Warren, Vermont, take Plunkton Road to the Blueberry Lake trailhead

Please practice Leave No Trace ethics, such as carry out what you carry in on all trails.

Trail Descriptions:

Tootsie Roll: Beginner - Tech: 1 Flow: 5

Tootsie Roll is to the north of Lenord's Loop, and the easiest and shortest loop at Blueberry Lake. Tootsie Roll is fun for all abilities and features wide views of the lake and surrounding mountains.

Lenord's Loop: Beginner/Intermediate - Tech: 1 Flow: 5

Start at the main trailhead on the north side of the earthen dam on Plunkton Rd. Follow the trail to the signed intersection, then down to a bridge over the stream. After crossing, climb briefly until reaching an intersection. Go right for an easier climb, left for a moderately tougher ascent. These routes reconnect at a main intersection with the Flying Squirrel loop. Lenord's Loop is named for Lenord Robinson, the original designer of Blueberry Lake and the owner of Blueberry Lake Ski Touring Center.





U.S. Department of Agriculture **Forest Service**

Green Mountain & Finger Lakes National Forest 231 N. Main St. Rutland, VT 05701 (802) 747-6700 Phone

Website: www.fs.usda.gov/greenmountain

Flying Squirrel: Beginner/Intermediate - Tech:1 Flow: 5

To access Flying Squirrel, start with Lenord's Loop or enter at the Gravel Grind trail, a short steep climb. As the climb levels out, there is an intersection with the Flying Squirrel loop. Go right to meet the Lenord's Loop/ Flying Squirrel intersection, about .25 of mile further on the trail. Go left to ride the other direction on Flying Squirrel.

Suki's Alley: Intermediate/ Advanced - Tech: 2 Flow: 5

Suki's starts just above the double stream crossing on Tootsie Roll. Expect progressively more difficult features, with berms, rollers, rocks, wood bridges and optional lines. Suki's finishes near the main bridge at the bottom of Lenord's Loop. Due to steeper slopes and the flow of the trail, Suki's is open as a downhill only. True to MRV form, this downhill has some climbing too.

Amenta's Way: Intermediate - Tech: 2 Flow: 5

A loop off upper Lenord's Loop, w/lots of opportunities, berms, rocky features & scenic views of the Green Mountains.

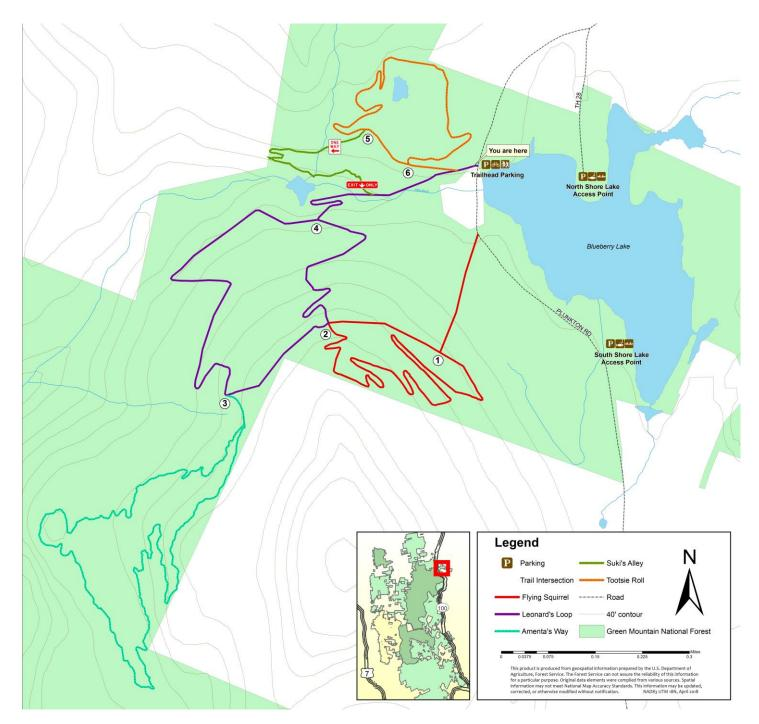
Area Services:

For all Emergencies: 911 or State Police Middlesex Barracks at 802-229-9191

911 Information: Located at 1825 Plunkton Road, Warren VT



Map:



For more information:

Rochester-Middlebury Ranger Districts, 99 Ranger Rd., Rochester, VT 05767, (802) 767-4261